

Sarah Schultz Beeck

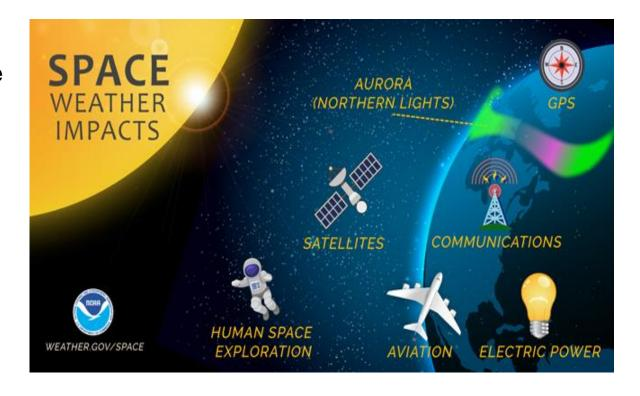
# **lonospheric effects on GNSS signals in Greenland**

14. June 2023 DTU Space



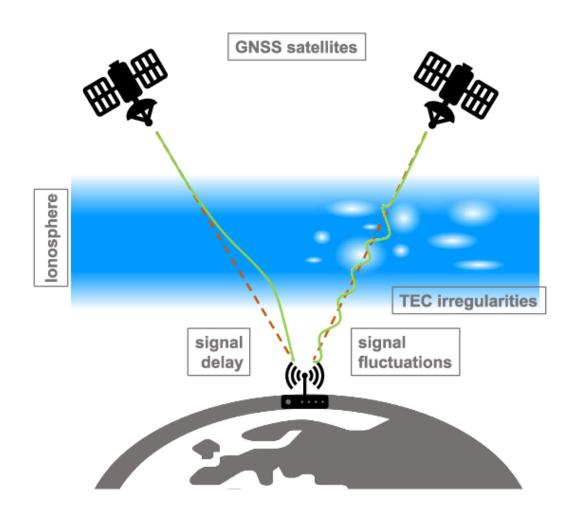
## **Purpose**

- The purpose is to investigate the possibility of near real time monitoring of the ionosphere above Greenland
- The motivation is that ionospheric scintillations can affect navigation in Greenland, where military activity, tourism, and transportation may be affected
- The effects can occur anytime during the solar cycle, but are more prominent during solar maximum





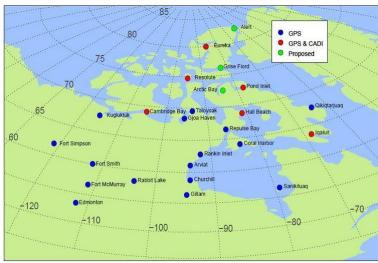
# **Ionospheric scintillation**

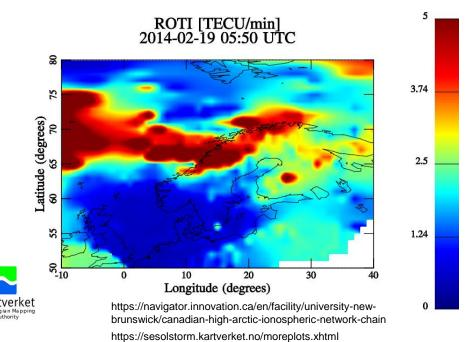




## Other monitoring systems

- CHAIN Canadian network of scintillation monitor
- Norwegian Mapping Authority TEC and ROTI maps above Scandinavia
- GNET There are currently two PolaRx5S receivers in Greenland

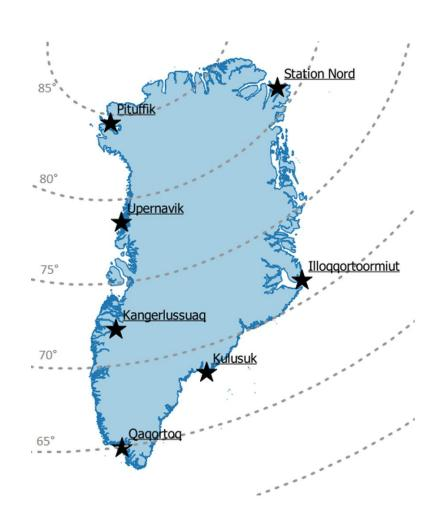




14. June 2023 DTU Space 4



The SWADO network





Multi frequency multi constellation receiver

GISTM – GNSS ionospheric scintillation and TEC monitor

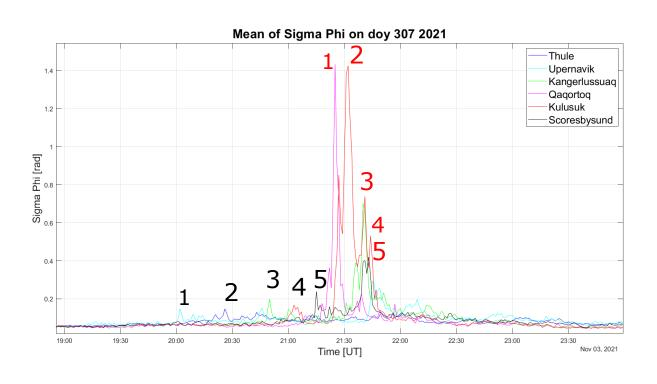
Samples at 100 Hz

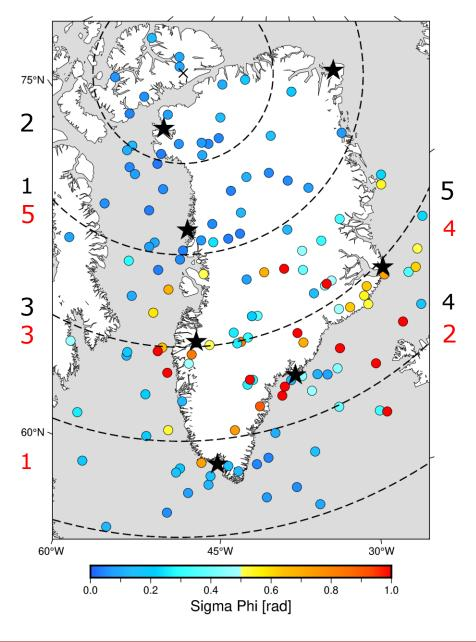
Computes ISMR files with 1-min resolution at the station



#### Time: 2021-11-03 21:42:00 Sigma Phi in Greenland

### **Visualisation of event**







# Impact map



0 - ?

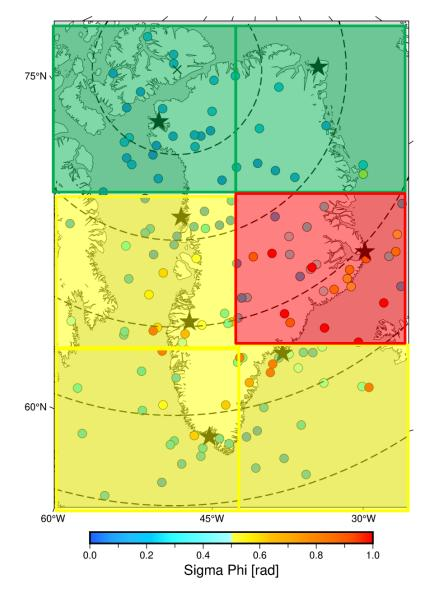


? - ?



? - ?

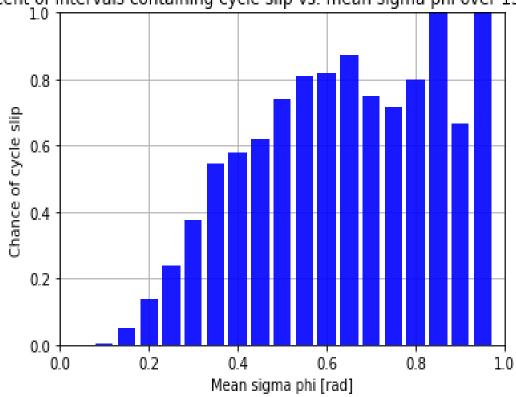
#### Time: 2021-11-03 21:42:00 Sigma Phi in Greenland





#### How do we find a threshold?

KLQ2: Percent of intervals containing cycle slip vs. mean sigma phi over 15 min on Galileo.



#### **Depends on:**

- Type of receiver
- Position of receiver
- GNSS constellations
- Time of data collection



## Work at the University of Bath

Compare sigma phi data with simulated sigma phi, to test the scintillation module for Greenland.

Run scintillation scenarios and investigate how Galileo and GPS are affected.